
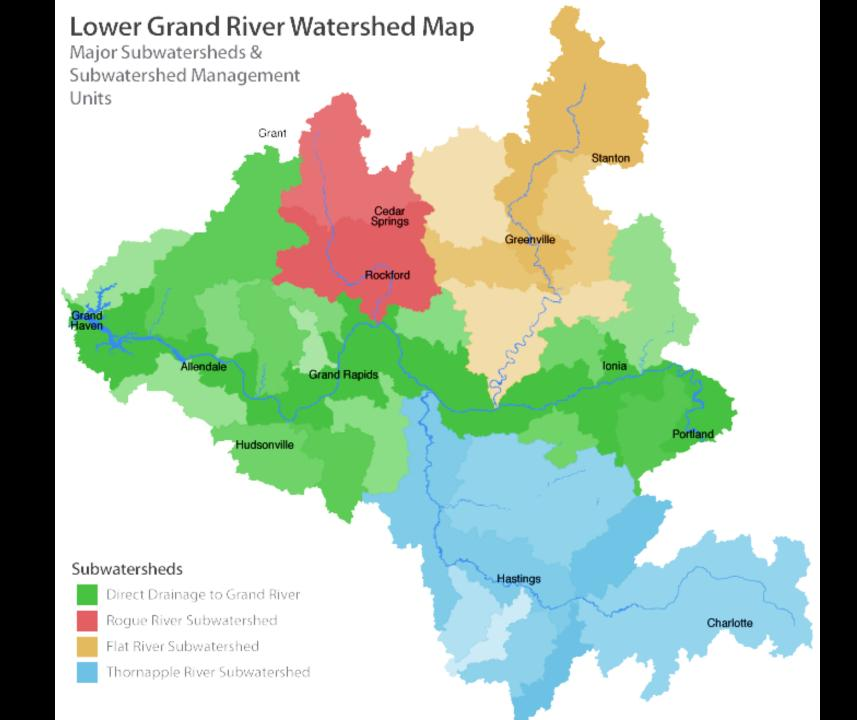
Grand Ríver Water Trail Lower Grand Ríver



Míchígan Water Traíl Summít September 15, 2016 Gary De Kock





































Welcome to the Grand River Heritage Water Trail



With headwaters near Jackson, the Grand River flows for 262 miles through Lansing and Grand Rapids before emptying into Lake Michigan at Grand Haven. The river drains over 5,500 square miles of Michigan's southern lower peninsula. Historically utilized as an important trade and transportation route, the Grand River is now recognized as a significant natural and recreational resource for citizens and visitors to the region.

The vision for the Grand River Heritage Water Trail is to reconnect people to the river by providing public access and information about its rich history, outstanding natural features, and other recreational resources.

For more information about river outfitten, historical and natural points of interest, interactive maps, key trips and events visit :



ww.miottawa.org/GRHWT

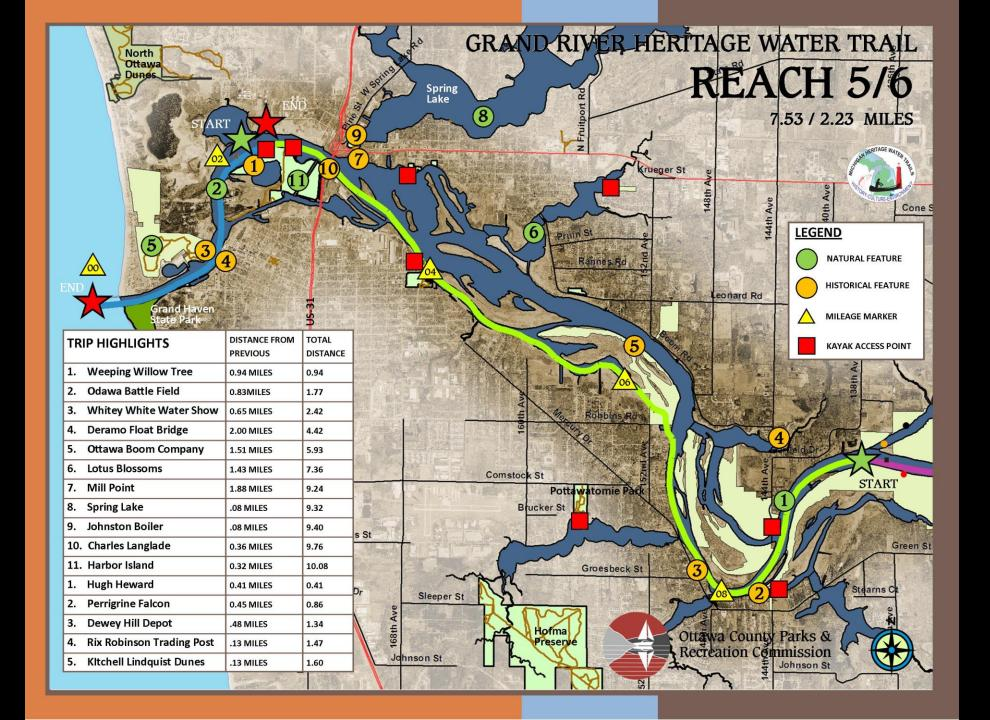
Distance to Lake Michigan 28.1 miles













River Rally is hosted by the River Network and will be held in Grand Rapids, Michigan on May 8-11, 2017. It will focus on education, inspiration, and celebration of our local rivers and watershed community.



Míssíon of LGROW: Díscover and restore all water resources and celebrate our shared water legacy throughout our entíre Grand Ríver Watershed community.

See you on the river!

Thank you Gary De Kock